

Florence County Planning Commission

March 26, 2024 6:00 PM

Agenda Florence County Planning Commission Regular Meeting Tuesday, March 26, 2024 6:00 P.M. County Complex Room 803

The Florence County Planning Department staff posted the agenda for the meeting on the information boards at the main entrance and the back entrance of the County Complex and on the information board at the entrance of the Planning and Building Inspection Department building.

I. Call to Order

- II. Review and Motion of Minutes
 - Meeting of February 27, 2024

III. Public Hearings

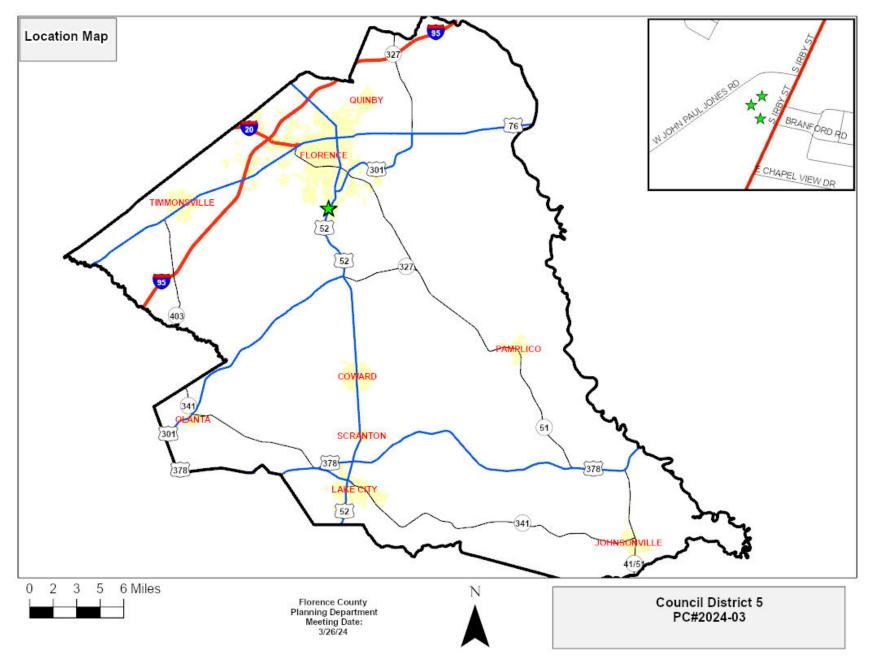
Map Amendments:

PC#2024-03	Map Amendment Requested By Church Family Investments, LLC To Change The Zoning Designation For Property Of Tax Map Number 00152, Block 01, Parcels 004, 005 and 091 Located At 3323, 3409 And 3401 S. Irby Street, Florence, SC From RU-1 Rural
	Community District To B-3 General Commercial District.
PC#2024-35	Map Amendment Requested By Karl L. Bowman To Change The Zoning Designation For Property Of Tax Map Number 00033, Block 04, Parcel 145 Located At 507 E. Smith Street, Timmonsville, SC From RU-1 Rural Community District To RU-2 Rural Resource District.

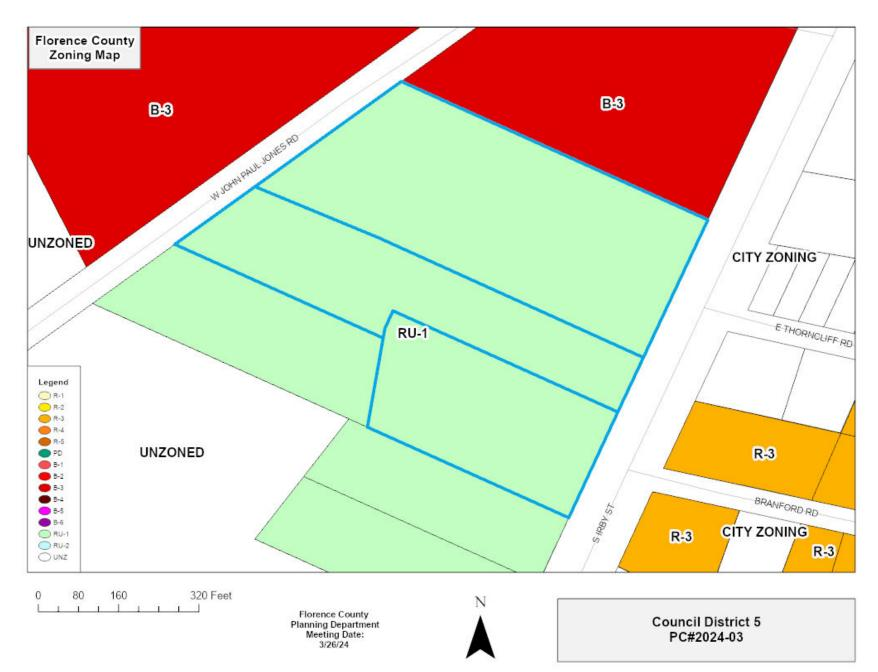
<u>PC#2024-03</u>

SUBJECT:	Map Amendment Requested By Church Family Investments, LLC To Change The Zoning Designation For Property Of Tax Map Number 00152, Block 01, Parcel 004, 005 and 091 Located At 3323, 3409 And 3401 S Irby Street, Florence, SC From RU-1 Rural Community District To B-3 General Commercial District.
LOCATION:	3323, 3409, 3401 S Irby Street, Florence
TAX MAP NUMBERS:	00152, Block 01, Parcel 004,005 and 091
COUNCIL DISTRICT(S):	5; County Council
OWNER OF RECORD:	Church Family Investments
APPLICANT:	Church Family Investments
ZONING/LAND AREA:	RU-1 Approximately 10.75 acres
WATER/SEWER AVAILABILITY:	City of Florence Water Only
ADJACENT WATERWAYS/ BODIES OF WATER:	None
FLOOD ZONE:	Zone X
PARCEL ZONING DESIGNATIONS:	RU-1

PC#2024-03 Location Map



PC#2024-03 Zoning Map



PC#2024-03 Aerial Map



0 80 160 320 Feet

Florence County Planning Department Meeting Date: 3/26/24



Council District 5 PC#2024-03

PC#2024-03 Subject Properties



PC#2024-03 Subject Properties




3401 S Irby Street

PC#2024-03 Subject Properties



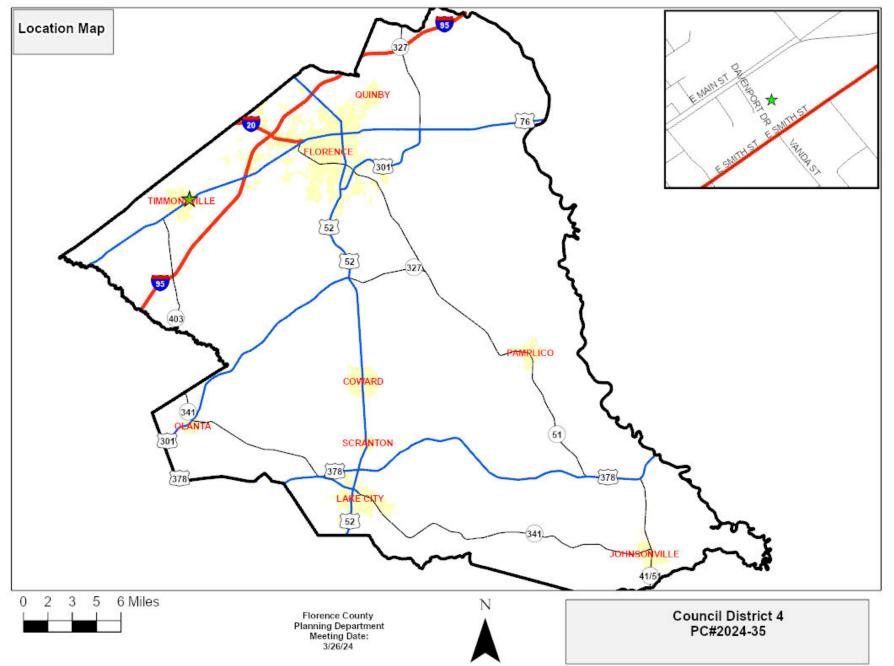
Comments/Questions



PC#2024-35

SUBJECT:	Map Amendment Requested By Karl L. Bowman To Change The Zoning Designation For Property Of Tax Map Number 00033, Block 04, Parcel 145 Located At 507 E. Smith Street, Timmonsville, SC From RU-1 Rural Community District To RU-2 Rural Resource District.
LOCATION:	507 E Smith Street, Timmonsville
TAX MAP NUMBERS:	00033, Block 04, Parcel 145
COUNCIL DISTRICT(S):	4; County Council
OWNER OF RECORD:	Karl L & Mary F Bowman
APPLICANT:	Karl L Bowman
ZONING/LAND AREA:	RU-1 Approximately 10.22 acres
WATER/SEWER AVAILABILITY:	City of Florence
ADJACENT WATERWAYS/ BODIES OF WATER:	None
FLOOD ZONE:	Zone X
PARCEL ZONING DESIGNATIONS:	RU-1

PC#2024-35 Location Map



PC#2024-35 Zoning Map



N

0 100 200 400 Feet

Florence County Planning Department Meeting Date: 3/26/24

Council District 4 PC#2024-35

PC#2024-35 Aerial Map



0 100 200 400 Feet

Florence County Planning Department Meeting Date: 3/26/24



Council District 4 PC#2024-35


PC#2024-35 Subject Property



PC#2024-35 Subject Property



Comments/Questions



Agenda Florence County Planning Commission Regular Meeting Tuesday, March 26, 2024 6:00 P.M. County Complex Room 803

I. Other Business

II. Director's Report:

- Summary Plats (February 2024)
- Building Reports (February 2024)

III. Adjournment

THANK YOU FOR ATTENDING!

