

Florence County Board of Zoning Appeals

October 17, 2023 6:30 PM

Agenda Florence County Board of Zoning Appeals Regular Meeting Tuesday, October 17, 2023 6:30 p.m. County Complex Room 803

The Florence County Planning Department staff posted the agenda for the meeting on the information boards at the main entrance and lobby of the County Complex and on the information board at the entrance of the Planning and Building Inspection Department building.

I. Call to Order

II. Review and Motion of Minutes

• Meeting of September 19, 2023

Agenda Florence County Board of Zoning Appeals Regular Meeting Tuesday, October 17, 2023 6:30 p.m. County Complex Room 803

The Florence County Planning Department staff posted the agenda for the meeting on the information boards at the main entrance and lobby of the County Complex and on the information board at the entrance of the Planning and Building Inspection Department building.

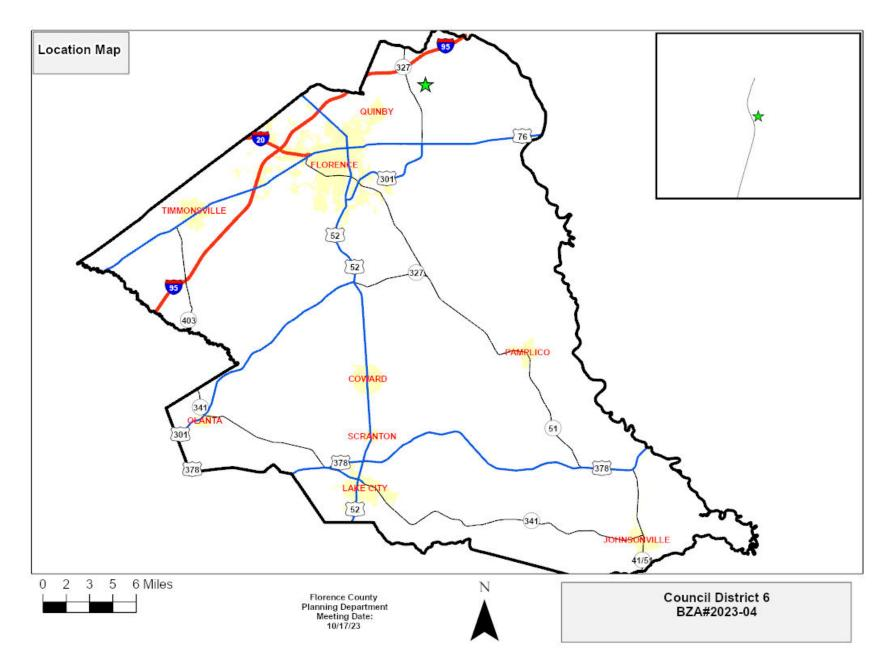
III. Public Hearings:

BZA#2023-03	A variance requested by John L. Johnson from requirements of the Florence County Code of Ordinances, Chapter 30 - ZONING ORDINANCE ARTICLE III. – CONDITIONAL USE REGULATIONS, Sec. 30-111(7) – Development standards for unzoned areas, for property located at 3201 E. Linda DR, Florence, SC 29506, as shown on Florence County Tax Map No. 90159, Block 01, Parcel 001.
BZA#2023-04	A variance requested by Henry Keith Henderson from requirements of the Florence County Code of Ordinances, Chapter 30 - ZONING ORDINANCE ARTICLE VII. – GENERAL AND ANCILLARY REGULATIONS, Sec. 30-246. – Accessory buildings and uses, for property located at 2812 Cypress Bend RD, Florence, SC 29506, as shown on Florence County Tax Map No. 02371, Block 02, Parcel 009.
BZA#2023-05	A variance requested by Phillip Oakley Spears Beckham from requirements of the Florence County Code of Ordinances, Chapter 30 - ZONING ORDINANCE ARTICLE VII GENERAL AND ANCILLARY REGULATIONS, Sec. 30-246(1) – Accessory buildings and uses, for property located at 3444 Lakeshore DR, Florence, SC 29501, as shown on Florence County Tax Map No. 00101, Block 01, Parcel 180.

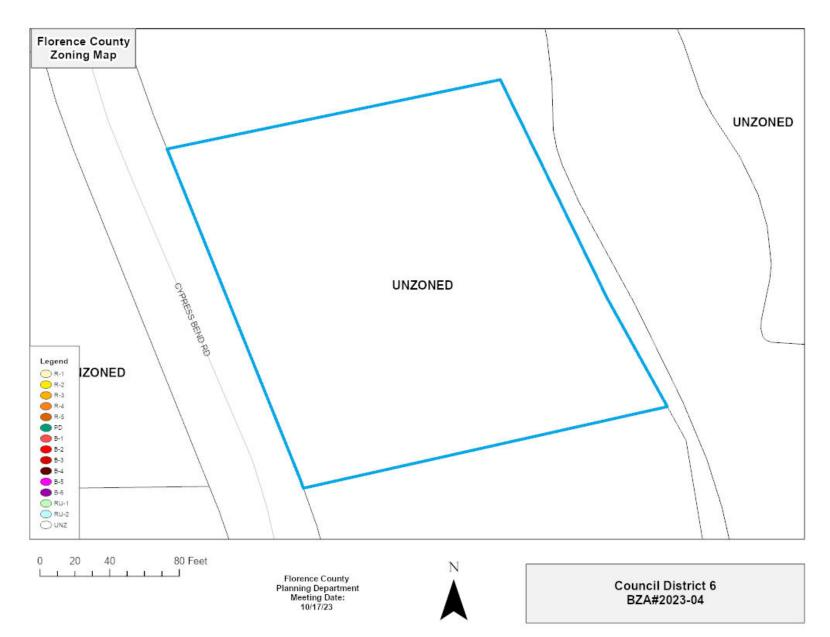
BZA#2023-04

SUBJECT:	A variance requested by Henry Keith Henderson from requirements of the Florence County Code of Ordinances, Chapter 30 - ZONING ORDINANCE ARTICLE VII. – GENERAL AND ANCILLARY REGULATIONS, Sec. 30-246 – Accessory buildings and uses, for property located at 2812 Cypress Bend Road Florence, SC 29506, as shown on Florence County Tax Map No. 02371, Block 02, Parcel 009.	
LOCATION:	2812 Cypress Bend Road, Florence, SC	
TAX MAP NUMBER:	02371, Block 02, Parcel 009	
COUNCIL DISTRICT(S):	6; County Council	
OWNER OF RECORD:	Henry & Kathryn Henderson	
APPLICANT:	Henry Keith Henderson	
LAND AREA:	Approximately .96 acres	
VARIANCE REQUESTED:	The variance requested would allow the owner to place an accessory structure in a prohibited location established by the Florence County Code of Ordinances.	

BZA#2023-04 Location Map



BZA#2023-04 Zoning Map



BZA#2023-04 Aerial Map





Florence County Planning Department Meeting Date: 10/17/23



Council District 6 BZA#2023-04

BZA#2023-04 Public Notice



BZA#2023-04 Subject Property



BZA#2023-04 Site Pictures



BZA#2023-04 Adjacent Properties







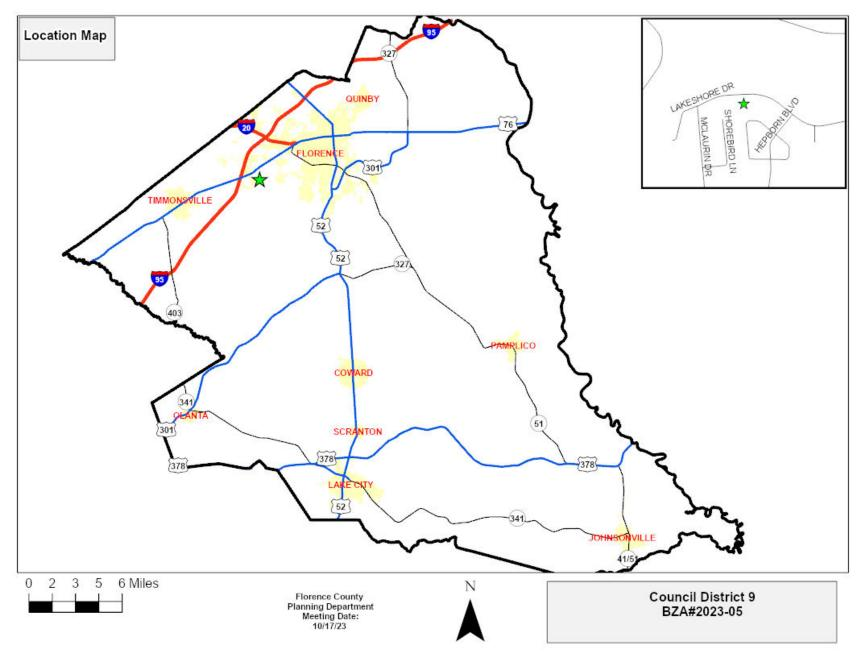
Comments/Questions



BZA#2023-05

SUBJECT:	A variance requested by Phillip Oakley Spears Beckham from requirements of the Florence County Code of Ordinances, Chapter 30 - ZONING ORDINANCE ARTICLE VII GENERAL AND ANCILLARY REGULATIONS, Sec. 30-246(1) – Accessory buildings and uses, for property located at 3444 Lakeshore Dr. Florence, SC 29501, as shown on Florence County Tax Map No. 00101, Block 01, Parcel 180.
LOCATION:	3444 Lakeshore Drive, Florence, SC
TAX MAP NUMBER:	00101, Block 01, Parcel 180
COUNCIL DISTRICT(S):	9; County Council
OWNER OF RECORD:	Spears Beckham
APPLICANT:	Phillip Oakley & Spears Beckham
LAND AREA:	Approximately .69 acres
VARIANCE REQUESTED:	The variance requested is to allow an existing accessory structure to remain in its current location, which extends into the rear setback area.

BZA#2023-05 Location Map



BZA#2023-05 Zoning Map

Florence County Zoning Map			
Legend R-1 R-2 R-3 R-4 R-5 PD S-1 S-2 S-3 S-4	UNZONED		
● 5-5 ● 5-5 ● RU-1 ● RU-2 ○ UNZ			
0 20 40 80 Feet Florence Planning Meetin 10/*	e County Department ng Date: 17/23	Council Distri BZA#2023-0	ct 9)5

A

BZA#2023-05 Aerial Map



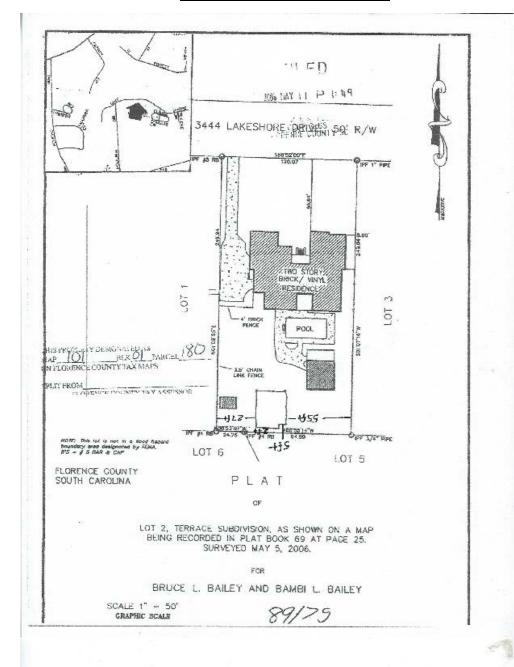
0 20 40 80 Feet

Florence County Planning Department Meeting Date: 10/17/23



Council District 9 BZA#2023-05

BZA#2023-05 Plat



BZA#2023-05 Public Notice



BZA#2023-05 Subject Property



BZA#2023-05 Site Pictures



BZA#2023-05 Adjacent Properties





Comments/Questions




Agenda Florence County Board of Zoning Appeals Regular Meeting Tuesday, October 17, 2023 6:30 p.m. County Complex Room 803

The Florence County Planning Department staff posted the agenda for the meeting on the information boards at the main entrance and the back entrance of the County Complex and on the information board at the entrance of the Planning and Building Inspection Department building.

- I. Other Business
- II. Adjournment

Meeting Adjourned



Thanks for attending!